
UNHCR Emergency Operations

Terry Morel Director Division of Emergency, Security and Supply





UNHCR is prepared for sudden-onset, large-scale and simultaneous humanitarian emergencies, able to deliver an initial response within the first 72 hours of an emergency being declared, and for up to 600,000 persons of concern.



Emergency Preparedness and Response

- UNHCR and partners
- Inter-Agency partnerships and the Transformative Agenda
- UNHCR emergency procedures



HCR

ariat des Nations Unies pour les ré

Standby Partnerships



- Canadem (Canada)
- CDC
- DRC (Denmark)
- DSB (Norway)
- DFID (UK)
- Emergency.lu (Luxemburg)
- IHP
- Irish Aid
- MSB
- NRC
- REdR Australia
- Save the Children Norway
- SDC/SHA
- THW Germany
- Veolia Environement Foundation
- White Helmets Commission
- Turkish Red Crescent





NORWEGIAN REFUGEE COUNCIL





Operational support: Core Relief Items

- Blankets
- Plastic tarpaulin & plastic sheeting
- Tents
- Solar lanterns
- Jerry cans & buckets
- Mosquito nets
- Sleeping mats
- Kitchen sets
- Warehouses vehicles generators
- Mobile office and accommodation

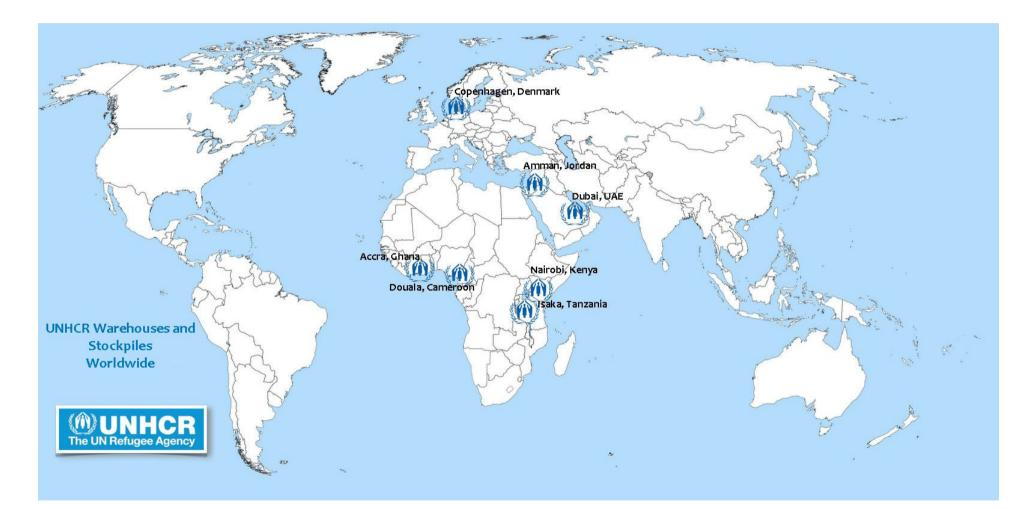


UNHCR

lations High Commissioner for Refugees mmissariat des Nations Unies pour les réfugiés

UNHCR Global Stockpiles





Overview of 2013- Emergency Deployments and Relief Items

UNHER United Nations High Commissioner for Refugees Haut Commissariat des Nations Unies pour les réfugiés

S	Region	No of Deployments (until 15/10/13)
.5	Africa	127
	Americas	2
	Asia and the Pacific	20
	Europe	26
	Middle East and North Africa	134
	Total	309

Deployments

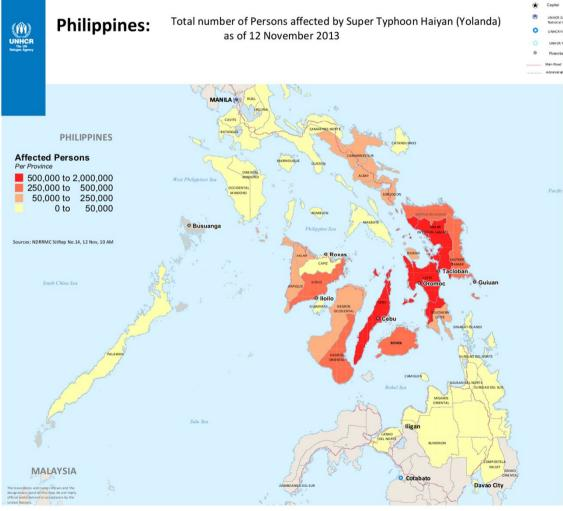
Relief Items

	Quantity	Weight (mt)
2013		
Airlifts	53	2,330
Land		13,357
Total		15,687

Typhoon Haiyan in the Philippines



- <u>Situation in numbers</u>
- Affected population: 14.1 million
- Persons displaced: 4.1 million
- . Damaged homes: 1.1 million
 - Destroyed homes: 550,928
 - Casualties: 6,190
- •
- Missing: 1,785



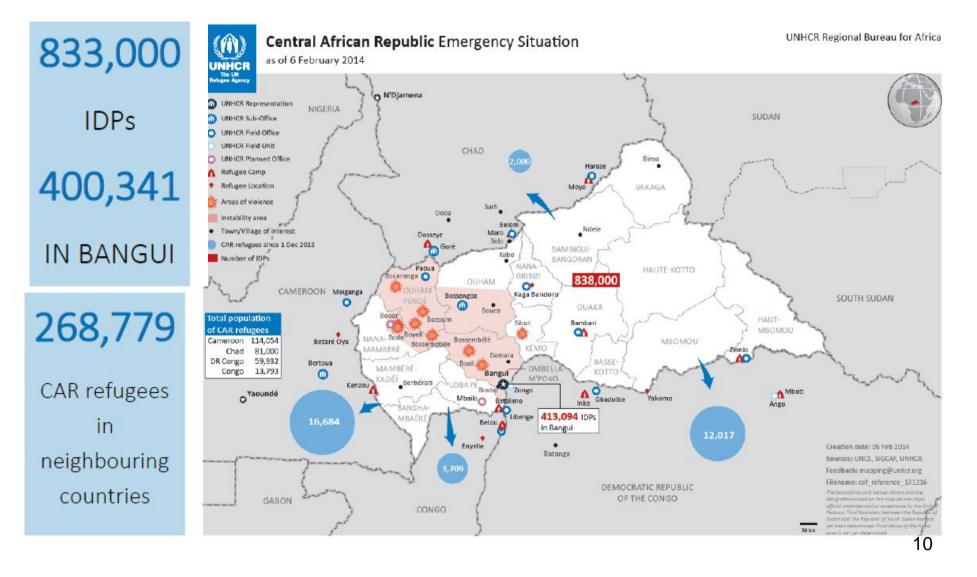
Philippines- UNHCR Emergency Response





Central African Republic- Situation





CAR- UNHCR Response





UNHCR WORKING WITH PARTNERS

Comité National Pour les Réfugiés (CNR) | Centre de Support en Santé Internationale (CSSI)









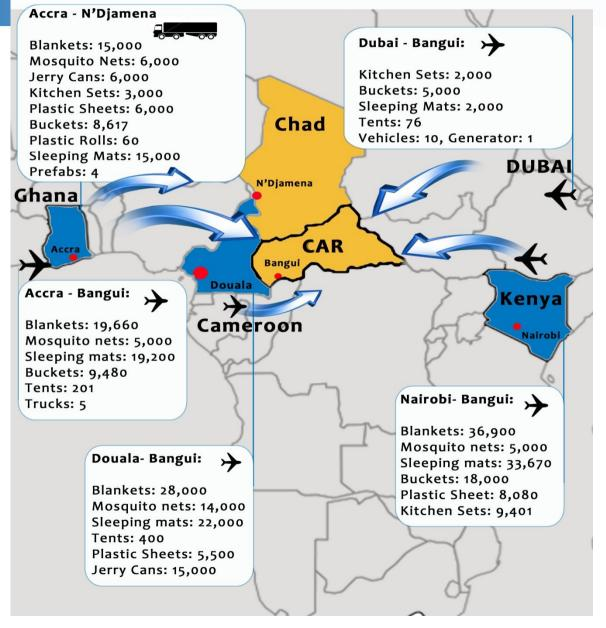
NISH

EFUGEE

Central African Republic Emergency Deliveries December, 2013 - 11 February, 2014







UNHCR Regional Bureau for Africa

SOUTH SUDAN EMERGENCY SITUATION MAP as of 16 Jan 2014 UNHCR The UN Refugee Agency O UNHCR Presence ▲ Refugee settlement Refugee location SUDAN Kadugli Fighting Areas of violence // IDP movements O Assosa Adjoung Yida' Buni SO Thok South Sudanese refugees Abyei Malakal Pariang 0 0 Addis Number of IDPs UPPER Ababa NORTHERN Aweil NILE 0 EL GHAZAL UNITY O Gambella Kuajok 0 WARRAP ETHIOPIA 413,634ª 0 WESTERN BAHR Wau CENTRAL JONGLEI EL GHAZAL AFRICAN REPUBLIC Rumbek 0 AKES Bo O WESTERN EQUATORIA *including 65,500 at UNMISS compounds Refugees and Asylum-Seekers in South Sudan EASTERN Juba *This is an estimate, which also includes by states as of Dec 2013 CENTRAL nomadic groups. Out of these 10,000, EQUATORIA Yambio 1,371 individuals have been confirmed Congo Ethiopia CAR Sudan ۲ refugees by the Government of Sudan. EQUATORIA Upper Nile 0 Rhino OAdjumani Kakuma Unity Creation date: 16 Jan 2014 DEMOCRATIC REPUBLIC OF Arua 0 Sources: UNCS, UNHCR KENYA THE CONGO Central Equatoria Feedback: mapping@unhcr.org UGANDA Filename: ssd_reference_140108 45,239 Western Equatoria The boundaries and names shown and the designations used on this map do not imply

150,000

120,000

Jonglei

30,000

60,000

90,000

Δ

Kiryandongo

13

official endorsement or acceptance by the United

Nations. Final boundary between the Republic of Sudan and the Republic of South Sudan has not yet been determined. Final status of the Abyei

area is not yet determined.

50 km

South Sudan Emergency Response





Challenges Today



Thank you!

